



BROADWAY STREETSCAPE IMPROVEMENTS

OUTLINE

- 1. History
- 2. Existing Conditions
- 3. Previous Engagement
- 4. Project Location
- 5. Project Scope
- 6. Timeline and Next Steps



BROADWAY STREETSCAPE IMPROVEMENTS: HISTORY

Broadway is historically Oakland's "main street"



Source: https://www.spur.org/publications/urbanist-article/2015-02-03/four-plans-shaped-downtown-oaklands-first-100-years



BROADWAY STREETSCAPE IMPROVEMENTS: EXISTING CONDITIONS

Broadway is a major transit corridor:

- 9 AC Transit bus routes
- 20-40 buses per hour
- 2 BART Stations
- 0.3 miles from Amtrak and SF Bay Ferry



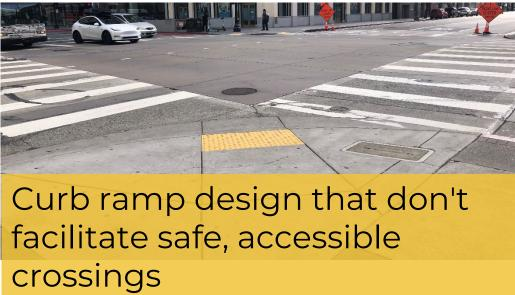




DEPARTMENT OF TRANSPORTATION

BROADWAY STREETSCAPE IMPROVEMENTS: EXISTING CONDITIONS







BROADWAY STREETSCAPE IMPROVEMENTS: PREVIOUS ENGAGEMENT

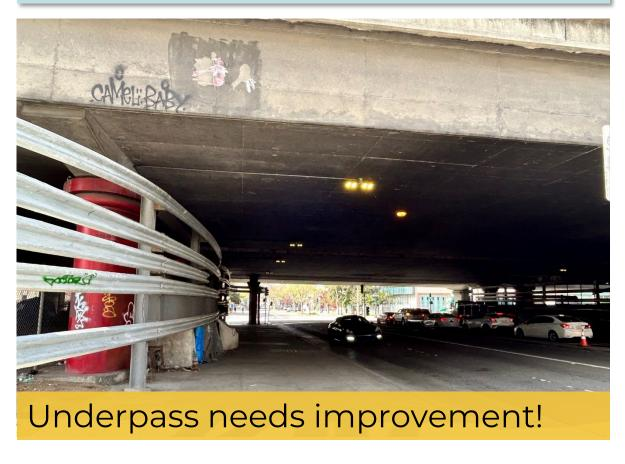
Several plans and programs have called for improvements on Broadway:

- 2017 Pedestrian Plan
- 2019 Bike Plan
- Downtown Oakland Specific Plan
- Transit Action Strategy
- Howard Terminal Transportation Plan
- Capital Improvement Program



BROADWAY STREETSCAPE IMPROVEMENTS: PREVIOUS ENGAGEMENT

Through years of engagement, several key themes have emerged





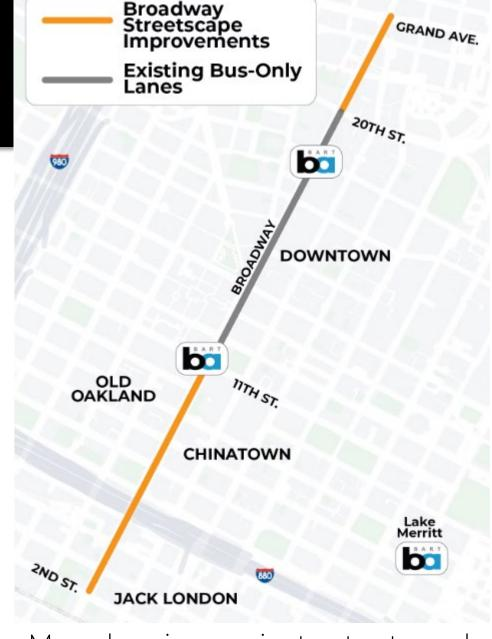
High speeds and low lighting make people feel unsafe while walking



Crossings near I-880 are dangerous

BROADWAY STREETSCAPE IMPROVEMENTS: PROJECT LOCATION

- Located on Broadway from 2nd
 Street to 11th Street and from 20th
 Street to Grand Avenue.
- Expands existing bus-only lanes on Broadway.
- Overlaps with many other upcoming projects



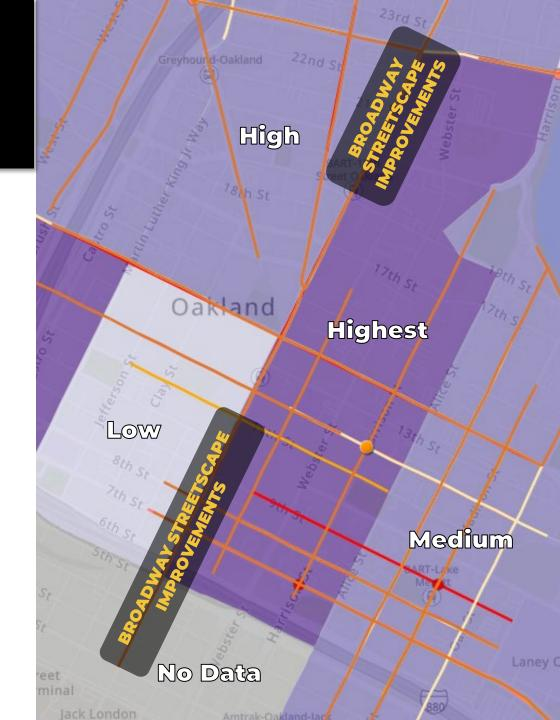




BROADWAY STREETSCAPE IMPROVEMENTS: PROJECT LOCATION

The project improves accessibility, safety, and climate resiliency in a high and highest Priority Equity census tracts and on the high injury network.





BROADWAY STREETSCAPE IMPROVEMENTS: ADDRESSING INEQUITIES

Existing Disparities

- Majority of AC Transit riders identify as Black (35%) or Hispanic (20%) and 70% report making less than \$50,000/year.¹
- 1.5 times as many people with disabilities living in the project area compared to citywide.²



How Project Addresses Disparity

- Improves bus time travel and reliability
- Improves accessibility of bus stops
- Upgrades curb ramps and pedestrian signals to meet ADA standards
- **1. Data source:** Alameda-Contra Costa Transit District 2017-18 Onboard Survey Summary of Findings.
- **2. Oakland population data source:** *American Community Survey (ACS)* 2016 1-Year Estimates.

BROADWAY STREETSCAPE IMPROVEMENTS: PROJECT SCOPE

Project Scope:

- New ADA curb ramps, bulb-outs, and high-visibility crosswalks
- Bus-only lanes and Transit Signal Priority (TSP)
- Upgrade traffic signals
- Eliminate curved right turn at 6th Street





BROADWAY STREETSCAPE IMPROVEMENTS: PROJECT SCOPE

Project Scope (continued):

- Underpass improvements
- Wayfinding signage
- Lowering the speed as part of a <u>new ordinance</u> to reduce serious crashes
- Fiber-optic cabling to enable free WiFi



An example from San Jose, California, of lighting fixtures in an underpass



BROADWAY STREETSCAPE IMPROVEMENTS: IMPLEMENTING AB43

Lowering the speed limit on Broadway

- AB 43 was signed into law in late 2021
- Oakland City Council approved an ordinance in late 2022 to lower speed limits in business activity districts
- This project would lower the speed limit from 25 mph to **20 mph** on Broadway






BROADWAY STREETSCAPE IMPROVEMENTS: TIMELINE AND NEXT STEPS

Prior planning and engagement

Broadway is identified as a priority.

Design and engagement



Additional engagement

Conducted as part of the Howard Terminal Transportation Plan & RAISE grant application

Construction

2026

Construction likely to begin. Impacted residents and businesses will be informed.

BROADWAY STREETSCAPE IMPROVEMENTS: OUTREACH AND ENGAGEMENT

Timeline	Goals of Engagement
Summer 2023	 Confirm if priorities align with previous recommendations Understand needs along the corridor
Fall 2023	 Coincide with design process and get feedback on preliminary designs
Winter 2023/2024	 Provide updates and gather feedback on 35-65% designs
Spring 2024	 Provide updates about progress up to 100% design

BROADWAY STREETSCAPE IMPROVEMENTS



Contact

mpd@oaklandca.gov

Project Webpage

www.oaklandca.gov/broadway